



The human dimension of fire regimes on Earth

David M. J. S. Bowman^{1*}, Jennifer Balch², Paulo Artaxo³, William J. Bond⁴, Mark A. Cochrane⁵, Carla M. D'Antonio⁶, Ruth DeFries⁷, Fay H. Johnston⁸, Jon E. Keeley^{9,10}, Meg A. Krawchuk¹¹, Christian A. Kull¹², Michelle Mack¹³, Max A. Moritz¹⁴, Stephen Pyne¹⁵, Christopher I. Roos¹⁶, Andrew C. Scott¹⁷, Navjot S. Sodhi^{18†} and Thomas W. Swetnam¹⁹

¹School of Plant Science, Private Bag 55, University of Tasmania, Hobart, Tas., Australia, 2NCEAS, 735 State Street, Suite 300, University of Santa Barbara, Santa Barbara, CA, USA, ³Instituto de Física, Universidade de São Paulo 1516, Rua do Matão, Travessa R. 187, São Paulo, SP, Brazil, ⁴Botany Department, University of Cape Town, Rondebosch, South Africa, 5Geographic Information Science Center of Excellence (GIScCE) South Dakota State University, Brookings, SD, USA, ⁶Environmental Studies Program and Department of Ecology, Evolution and Marine Biology, University of California, Santa Barbara, CA, USA, ⁷Ecology, Evolution & Environmental Biology, Columbia University, New York, NY, USA, 8 Menzies Research Institute, University of Tasmania, Private Bag 23, Hobart, Tas., Australia, ⁹US Geological Survey, Western Ecological Research Center, Sequoia-Kings Canyon Field Station, Three Rivers, CA, USA, ¹⁰Department of Ecology and Evolutionary Biology, University of California, Los Angeles, CA, USA, ¹¹Department of Environmental Science, Policy and Management, University of California, Berkeley, CA, USA, 12 School of Geography and Environmental Science, Monash University, Melbourne, Vic., Australia, ¹³Department of Biology, University of Florida, Gainesville, FL, USA, 14 Environmental Science, Policy, and Management Department, University of California, Berkeley, CA, USA, 15 School of Life Sciences, Arizona State University, Tempe, AZ, USA, 16Department of Anthropology, Southern Methodist University, Dallas, TX, USA, 17 Department of Earth Sciences, Royal Holloway University of London, Egham, UK, 18 Department of Biological Sciences, Faculty of Science, National University of Singapore, Singapore, 19Laboratory of Tree-Ring Research, The University of Arizona, Tucson, AZ, USA

*Correspondence: David M.J.S. Bowman, School of Plant Science, Private Bag 55, University of Tasmania, Hobart, Tas. 7001, Australia. E-mail: david.bowman@utas.edu.au †Deceased.

Re-use of this article is permitted in accordance with the Terms and Conditions set out at http:// wileyonlinelibrary.com/onlineopen#Online Open_Terms.

ABSTRACT

Humans and their ancestors are unique in being a fire-making species, but 'natural' (i.e. independent of humans) fires have an ancient, geological history on Earth. Natural fires have influenced biological evolution and global biogeochemical cycles, making fire integral to the functioning of some biomes. Globally, debate rages about the impact on ecosystems of prehistoric human-set fires, with views ranging from catastrophic to negligible. Understanding of the diversity of human fire regimes on Earth in the past, present and future remains rudimentary. It remains uncertain how humans have caused a departure from 'natural' background levels that vary with climate change. Available evidence shows that modern humans can increase or decrease background levels of natural fire activity by clearing forests, promoting grazing, dispersing plants, altering ignition patterns and actively suppressing fires, thereby causing substantial ecosystem changes and loss of biodiversity. Some of these contemporary fire regimes cause substantial economic disruptions owing to the destruction of infrastructure, degradation of ecosystem services, loss of life, and smoke-related health effects. These episodic disasters help frame negative public attitudes towards landscape fires, despite the need for burning to sustain some ecosystems. Greenhouse gas-induced warming and changes in the hydrological cycle may increase the occurrence of large, severe fires, with potentially significant feedbacks to the Earth system. Improved understanding of human fire regimes demands: (1) better data on past and current human influences on fire regimes to enable global comparative analyses, (2) a greater understanding of different cultural traditions of landscape burning and their positive and negative social, economic and ecological effects, and (3) more realistic representations of anthropogenic fire in global vegetation and climate change models. We provide an historical framework to promote understanding of the development and diversification of fire regimes, covering the pre-human period, human domestication of fire, and the subsequent transition from subsistence agriculture to industrial economies. All of these phases still occur on Earth, providing opportunities for comparative research.

Keywords

Fire and culture, fire management, fire regime, global environmental change, landscape fire, palaeoecology, prehistoric human impacts, pyrogeography.

INTRODUCTION

Debate over the concept of 'background' natural processes (i.e. independent of humans) and over the role of humans in driving global environmental change requires an understanding of the influence of anthropogenic fire on ecological systems (Crutzen, 2002; Crutzen & Steffen, 2003; ACIA, 2004; Steffen et al., 2007; Zalasiewicz et al., 2011). What recommends fire as an ideal topic through which to investigate humanenvironmental coupling is its leading role in an ancient narrative about how humans and the Earth have interacted (Goudsblom, 1992). Humans enjoy a monopoly over fire's use; indeed, its possession is a defining trait of humanity. We have made fire a near-universal catalyst for most of our exchanges with the world around us, from technology to land use. Our continuous use of fire is culturally framed and transmitted, and it continues to undergo rapid changes in expression (Pyne, 2000). Oddly, given the significance of fire to humanity and to the Earth system, there is little understanding of this interplay. Appreciation of the evolving relationships and geographic patterns of anthropogenic landscape burning are crucial because the survival of many species and ecosystems hinges on understanding the historical range of variability in fire activity (Jackson & Hobbs, 2009; Keane et al., 2009). This perspective also has substantial implications for the intellectual basis of fire management that extends beyond the sciences into the realm of cultural values, illuminating how different cultures think about fire and how their institutions seek to manage it (Goudsblom, 1992; Pyne, 2000, 2001; Laris, 2002). Our purpose here is to describe the historical development of humanity's relationship with fire and the role humans play in the diversification of contemporary fire regimes globally, thus providing a framework for thinking about how humans influence fire regimes in space and time.

PREHISTORIC HUMAN INFLUENCE ON FIRE REGIMES

Charcoal in the sedimentary record reveals continuous fire activity on Earth since the late Silurian, a period of roughly 400 million years (Scott, 2000, 2010). Fire has been an important selective factor for plant evolution and has shaped the development of some biomes (Simon et al., 2009; Crisp et al., 2010, 2011), for example contributing to the diversification and spread of angiosperms (Bond & Scott, 2010) and to the development and global spread of highly flammable savannas in the late Cenozoic (Keeley & Rundel, 2005), the habitat in which human ancestors evolved. The ubiquity of background natural fire activity in these environments makes it impossible to date when hominins began to use fire, although archaeological deposits provide reliable evidence for routine controlled use of fire by the Middle Pleistocene, 690-790 ka (Goren-Inbar et al., 2004; Roebroeks & Villa, 2011). It has been suggested that fire may have contributed to the evolution of Homo species by enabling the cooking of food as early as the Lower Pleistocene (Wrangham, 2009).

Reconstructions of palaeofire regimes for different ecosystems and biomes rely on a diverse range of proxies, with variable spatial and temporal resolutions (Whitlock et al., 2010) (Fig. 1). These data generate debate, particularly about the overall importance of anthropogenic burning in the distant past. Nonetheless, virtually all palaeofire scientists, biogeographers and anthropologists recognize that humans have used fire over sustained periods of time for a plethora of local-scale, domestic purposes and to modify nearby habitats. Disagreements arise over the spatial extent of human modification, whether these effects were intentional or unintentional, and the degree to which humans overrode otherwise natural fire regimes. These disagreements are especially vigorous for regions and time periods with relatively low human population densities and/or high lightning strike densities that provide plentiful natural ignition sources, such as tropical savannas. The primary means by which early humans influenced fire regimes was by increasing the number of ignitions and changing their timing, as well as by altering fuel structure and abundance. The impact of increased numbers of humancaused fires is relative to background rates of natural ignitions. In environments more or less saturated by lightning ignitions, humans would have contributed relatively little to the frequency of ignitions, although they could have substantially altered the seasonal timing and locations of ignitions and altered fuels by introducing grazing animals or hunting megafauna (Savage & Swetnam, 1990; Flannery, 1994; Gill et al., 2009).

Three important sets of information are needed to distinguish human burning reliably in the palaeoecological record: (1) temporal or spatial changes in fire activity and vegetation apparent from palaeoecological proxies (see Fig. 1), (2) a demonstration that these changes are not predicted by climate-fuels-fire relationships and palaeoclimate reconstructions for the period of fire regime change, and (3) a demonstration that fire regime changes coincide in space and time with changes in human history (e.g. technological, economic, political, or demographic changes, including colonization of new lands) known from archaeology, anthropology and historical sources. For these reasons, oceanic islands that were infrequently burnt prior to human colonization in the late Holocene, such as New Zealand, with its high-resolution and well-dated sedimentary records, are ideal systems through which to study the ecological impact of anthropogenic burning. For example, McWethy et al. (2010) show that the colonization of the south island of New Zealand 800 years ago was marked by a rapid burst of burning and associated loss of forest cover, which failed to recover in lower-rainfall regions. Here, the flora had few species with adaptations to recover from fire (Bond et al., 2004), and charcoal in the sedimentary record suggested that fire occurred less than twice per millennium prior to human settlement. It is much harder to detect the impact of humans in Australia, given that fire has been an important feature of the environment since at least the late Cenozoic and the flora has developed adaptations to survive and recover from burning (Crisp et al., 2010, 2011; He

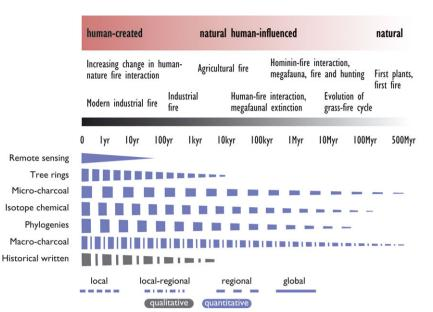


Figure 1 Summary of the available historical sources and palaeoecological proxies to reconstruct fire regimes, spanning the period from the advent of fire on Earth in deep time to the modern industrial period characterized by fossil fuel combustion. The spatial and temporal resolution of all these approaches varies and decays with increasing time depth, constraining our understanding of fire regimes, especially before the Industrial Revolution.

et al., 2011). Furthermore, human colonization occurred in the late Pleistocene, at the limit of radiocarbon dating, so archaeological sites are few and difficult to date reliably. Thus, determining, for example, if fire was a cause or an effect of the extinction of the Australian megafauna in the late Pleistocene remains controversial given the available data. Miller et al. (2005) suggest that sustained Aboriginal burning triggered 'ecosystem collapse' by degrading habitats, in contrast to the suggestion that over-hunting of large herbivores caused increased fuel build-up and thus subsequent changes to fire regimes (Flannery, 1994). Alternative plausible views are that: (1) overhunting, not fire, was pivotal to the extinctions (Roberts & Brook, 2010), (2) there was an interaction among effects of human impacts (Brook & Bowman, 2002), or (3) there was possibly a human-climate interaction (Murphy et al., 2011).

The separation of the anthropogenic effect from 'natural' background fire regimes remains a source of debate in both academic and management communities. To many people, the concept of 'natural' fire regimes can only be applied to regions in the period prior to human colonization and settlement. But this use is problematic for fire regimes in Africa, where humans evolved. Confusingly, the term is sometimes used to describe all prehistoric fire regimes, whether or not they were dependent on human or lightning ignitions. For example, the USA Landscape Fire and Resource Management Planning Tools (LANDFIRE) includes Native American burning patterns within natural fire regimes. In the USA and Canada, forest fires ignited by lightning that do not threaten human populations or infrastructure are sometimes allowed to burn freely to allow the maintenance of 'natural' disturbances in these ecosystems. The intertwined relationships between humans, landscapes and fire throughout human history argue against a clear distinction between natural and anthropogenic fires. The notion of 'restoring natural fire regimes' without anthropogenic influence is neither possible nor useful.

However, understanding the relative influences of climate, human ignition sources, and cultural practices in particular settings underpins efforts to minimize damage from fire to human health, property, and ecosystems, and to limit greenhouse gas fluxes to the atmosphere.

CONTEMPORARY HUMAN FIRE REGIMES

Fire regimes can be thought of as a spatially variable template of fire intensity, severity, type, frequency, spatial scale and seasonality, within which biotas have co-evolved (Gill, 1975; Pausas & Keeley, 2009). Humans influence fire regimes in a multitude of ways, including by changing fuel types, modifying fuel structure and continuity, and igniting few or many fires in different seasons under various weather conditions (Tables 1 & 2). Motivations for manipulating fire regimes vary considerably and include arson and warfare, skilful management of natural resources (e.g. agriculture, ranching, forestry and wildlife management) and protection of infrastructure and urban areas. Despite the diversity and sophistication of fire use, humans cannot completely control the fires they set, nor always limit the spread of fires caused by natural ignitions. Some uncontrolled fires can be destructive, causing economic disruption, loss of life, damage to physical and mental health, and degradation of natural resources (e.g. pollution of air and water, losses of biodiversity and soil) (Cameron et al., 2009; Johnston, 2009). Nevertheless, fire is crucial for the functioning of many ecosystems, and thus in the provision of ecological services and the maintenance of biological diversity. Many human cultures, therefore, have an ambiguous relationship with landscape fires, which can create political tensions amongst groups with competing models of fire management. A contemporary global example concerns the deliberate use of fire to clear tropical rain forests – a process that can generate tension internationally if the smoke crosses national borders (Lohman et al., 2007). At a local scale, air pollution in urban

Table 1 How humans influence fire regime parameters by modifying key variables that affect fire activity.

Fire variable	Natural influences	Human influences	Fire regime parameters
Wind speed	Season	Climate change	Fire spread
	Weather	Land cover change	
	Topography		
	Land cover		
Fuel continuity	Terrain type (slope, rockiness,	Artificial barriers (roads, fuel breaks)	
	aspect)	Habitat fragmentation (fields)	
	Rivers and water bodies	Exotic grasses	
	Season	Land management (patch burning,	
	Vegetation (type, age, phenology)	fuel treatments)	
		Fire suppression	
Fuel loads	Tree, shrub and grass cover	Grazing	Fire intensity and severity
	Natural disturbances (e.g. insect	Timber harvests	
	or frost damage, windthrow)	Exotic species establishment	
	Herbivory	Fire suppression	
	Soil fertility	Fuel treatments	
	Season	Land use and land cover (deforestation,	
		agriculture, plantations)	
Fuel moisture	Season	Climate change	
	Antecedent precipitation	Land management (logging, grazing,	
	Relative humidity	patch burning)	
	Air temperature	Vegetation type and structure (species	
	Soil moisture	composition, cover, stem density)	
Ignition	Lightning	Human population size	Number and spatial and temporal patterns of fires
	Volcanoes	Land management	
	Season	Road networks	
		Arson	
		Time of day	
		Season	
		Weather conditions	

areas can be a side effect of deliberately set fires prescribed to decrease the risk of severe wildfires in flammable landscapes (Bowman & Johnston, 2005; Kochi *et al.*, 2010).

Although there is a general relationship between human population density and fire activity in some regions, these variables are not necessarily linearly related, being strongly influenced by the environmental setting (Venevsky et al., 2002; Syphard et al., 2007; Li et al., 2009). Small populations of humans can significantly increase the ignition density if these populations are highly mobile or inhabit landscapes where background fire activity is low, such as on islands where the target area for lightning is small (Wardle et al., 1997). Indeed, some of the most notorious examples of ecological impacts of anthropogenic burning come from islands where background fire activity was low (Olson & James, 1982; McWethy et al., 2010). The effect of humans on background fire regimes also varies markedly across gradients in primary productivity (McWethy et al., 2010; Whitlock et al., 2010), as outlined below.

Fire in high primary productivity environments

Tropical rain forests rarely burn naturally because of the very low coincidence of lightning with climate conditions suitable to carry fire. Even if a fire is initiated, the high moisture content in fuels generally prevents propagation. However, tropical rain forests can be completely transformed by humanset fires. Small-scale agriculturalists typically burn very small areas of tropical forests using slash and burn methods, but during exceptionally hot and dry years these fires may unintentionally spread over much wider areas. Fires set during droughts are also used to clear tropical rain forest to establish broad-scale agriculture, and fire spread in adjacent forests is further facilitated by the selective logging that typically precedes the agriculture frontier, creating a powerful feedback cycle (Cochrane, 2003). Furthermore, previously burnt rain forests are more likely to burn again. For example, fires during 1997-2006 burnt about 21% of forest cover on the tropical forested island of Borneo, with 6% of the land being burnt more than once (Langner & Siegert, 2009). Anthropogenic fire regimes in tropical rain forests increase the occurrence of fire weather, contributing to a fire-feedback. In Amazonia, for example, aerosols in smoke from deforestation fires can inhibit rain-cloud formation, thereby lengthening the fire season by 15-30 days (Bevan et al., 2009), thus creating a powerful feedback. Smoke plumes also enhance the power and frequency of positive cloud-to-ground lightning, the lightning type most strongly associated with wildfire ignitions. Because of long-distance smoke transport, these effects can last for

Table 2 Examples of how fire regimes have changed during the industrial era, from a representative cross-section of biomes from low to high latitudes. This ongoing transition is described in Fig. 3, in which pre-industrial fire regimes correspond to pyric phases C and D, and post-industrial fire regimes correspond to pyric phases E and F.

Biome	Pre-industrial fire regime	Post-industrial fire regime
Tropical rain forest	Very infrequent low-intensity surface fires with negligible long-term effects on biodiversity	Frequent surface fires associated with forest clearance causing a switch to flammable grassland or agricultural fields
Tropical savanna	Frequent fires in dry season causing spatial heterogeneity in tree density	Reduced fire due to heavy grazing causing increased woody species recruitment
Mid-latitude desert	Infrequent fires following wet periods that enable fuel build-up	Frequent fires due to the introduction of alien flammable grasses
Mid-latitude North American seasonally dry forests	Frequent low-intensity surface fires limiting recruitment of trees	Fire suppression causing high densities of juveniles and infrequent high-intensity crown fires
Boreal forest	Infrequent high-intensity crown fires causing replacement of entire forest stands	Increased high-intensity wildfires associated with global warming causing loss of soil carbon and switch to treeless vegetation

months and their influence extends well beyond the region where the fires occur. For example, smoke from fires in southern Mexico has been shown to increase the number of positive cloud-to-ground lightning strikes as far away as Ontario, Canada (Lyons *et al.*, 1998).

Fire in intermediate primary productivity environments

In the tropical savanna biome, frequent fires are common, given the seasonal occurrence of fire weather and a high incidence of lightning. Here, humans influence fire regimes but to a much lower degree than in tropical rain forests (Archibald *et al.*, 2009). For example, in Kruger National Park, South Africa, an analysis of a 50-year record showed that strongly contrasting styles of fire management had no substantial effect on area burnt or fire-free interval, but human ignitions strongly influenced the seasonal and spatial patterns of fires and thus, possibly, reduced fire intensity (van Wilgen et al., 2004). In southern Africa, Archibald *et al.* (2009) showed that burn area decreased with increased grazing, road density and human population density.

Fire in low primary productivity environments

Arid biome fires typically follow periods of above-average rainfall that produce sufficient biomass to carry fire (Bradstock, 2010). However, humans can change these systems by overgrazing and/or introducing flammable plant species that change the spatial and temporal structure of fuels. For example, flammable invasive grasses have made fires more frequent or more severe in the deserts of North America and Australia, thereby transforming large parts of these ecosystems (D'Antonio & Vitousek, 1992; Brooks & Matchett, 2006; Miller *et al.*, 2010).

HUMAN FIRE SUPPRESSION

Suppression of landscape fire by government authorities is increasingly driven by urban settlement in flammable land-

scapes (Hammer et al., 2007, 2009). This creates a dangerous juxtaposition of flammable vegetation, high densities of humans (who are the source of most ignitions), and associated infrastructure (Radeloff et al., 2005; Syphard et al., 2007). Sophisticated and costly technologies, such as aerial detections of ignitions and the use of aerial bombers to drop fire retardant, have been developed to fight fires on the 'wildlandurban interface', in conjunction with the establishment of firebreaks and pre-emptive burning of fuels under moderate weather conditions (Fig. 2). Under extreme weather conditions, these approaches fail in some shrubland and forest types because fuel continuity does not limit the spread of fires (Moritz et al., 2004, 2010). Mechanized fuel treatments are also being carried out across landscapes and can be effective in reducing fire intensity in some dry forests that formerly sustained frequent, low-severity surface fires (Finney et al., 2005). However, mechanical treatments are more controversial in some moist forest types because there is debate about the ecological justification of this method and about its efficacy in reducing large-scale fires (Schoennagel et al., 2009).

Recent catastrophic fires with tremendous losses in terms of property and lives have been experienced in the Mediterranean Basin, Israel, California, South Africa, southern Australia and Russia. These fires have demonstrated that, while fire management agencies on all five continents can reduce the fire hazards in these environments, they cannot completely prevent fires from spreading into urban environments. At the heart of fire management debates on the wildland-urban interface are political and cultural factors (Hammer et al., 2009). The combination of risks to life and property, the development of institutions tasked with controlling fires, and high media interest in the spectacle of agencies fighting uncontrolled fires has resulted in a widespread public perception that all landscape fires are 'disasters' that must be controlled, hampering rational debate about options for coexisting with inherently flammable landscapes (Fig. 2). This provides a significant political driver of increasing expenditure on fire management. For example, the US Forest Service is currently spending over US\$1 billion year⁻¹ fighting increasingly severe



Figure 2 Sophisticated fire-fighting technologies, such as aerial drops of fire retardants, have been developed to control fire activity in flammable landscapes, especially where humans have established settlement or valuable infrastructure. With permission from David McNew, Getty Images.

fires (González-Cabán, 2008). The use of planning statutes to segregate dwellings from flammable landscapes, to reduce diffuse settlement patterns across wildland–urban interfaces, has been suggested as an option to protect life and property. However, this approach does not enjoy political support and is at odds with the amenity values ex-urbanites place on residing in natural landscapes (Bradshaw, 1988; Buxton *et al.*, 2011). For instance, the compulsory purchase of land by government was one of the few recommendations of the Victoria Bushfire Royal Commission looking into the catastrophic Australian fires of 2009 that was not adopted by the Victorian Government (Teague *et al.*, 2010).

HUMANS AND GLOBAL FIRE ACTIVITY

Global analyses of past and current fire activity have provided insights into the interaction between climate and anthropogenic burning. Analyses of charcoal in sediment records over the past 21,000 years suggest that fire regimes respond primarily to changes in regional climate and/or climateinduced vegetation changes (Power et al., 2008). Increased fire activity has been shown during periods of rapid climate change (Marlon et al., 2009). In the Last Glacial Maximum, there was less biomass burning than today in most regions of the world, owing to generally colder and drier conditions. Regarding the last 2000 years, however, Marlon et al.'s (2008) charcoal analyses show that the dominant effect of climate on fire activity globally has increasingly been influenced by human land use. Charcoal levels decline between AD 1 and 1750, ascribed to the effects of cooling in the late Holocene, and then increase between AD 1750 and 1870, attributed to forest clearance in the Americas, Europe and Australia. Between AD 1870 and 1950, decreasing charcoal levels are explained by land-use changes and practices that have reduced fire prevalence, including forest clearance, grazing, and fire suppression policies. Nonetheless, such global syntheses that rely on charcoal records are unable to capture regional heterogeneity.

Also missed by this type of palaeoecological synthesis are abrupt changes in fire regimes associated with the first arrival of humans into infrequently burnt biomes (McWethy et al., 2010). Fire and climate histories for the past 1000 years derived from documentary sources, fire scars on tree rings, and charcoal in lake sediments from western North America indicate that climate has been the predominant control of inter-annual to decadal variability in fire regimes in conifer forests (Kitzberger et al., 2007). However, in many biomes there is insufficient data to allow us to disentangle anthropogenic and 'natural' fire effects and their interactions. For example, historically some of the most densely populated landscapes were in the semi-arid lowlands of the southern Pacific coast of North America, and these environments are often devoid of the charcoal records necessary for studying Holocene fire activity (Keeley, 2002).

Over the last 300 years, global human impacts have intensified. Ellis et al. (2010) suggest that only 5% of the ice-free land surface had been substantially modified by humans for agriculture and settlement just prior to the start of the Industrial Revolution, but by AD 2000 this had increased to 55%. This global landscape transformation was associated with widespread clearing and burning of forests to create farmland and with the combustion of large quantities of fossil fuels. Combined, these sources of combustion overturned the old relationships that had defined anthropogenic burning for thousands of years. Indeed, the concept of an 'Anthropocene', a geological time interval defined by anthropogenic impacts on the Earth system (Steffen et al., 2011; Zalasiewicz et al., 2011), took as its point of origin the late 18th century, when industrial combustion became prominent in many economies (Crutzen, 2002). Beyond consideration of the impacts on atmospheric chemistry and climate, however, the cascade of ecological consequences of anthropogenic burning since the Industrial Revolution has not been tracked systematically. Indeed, this historical process has not been recognized as a prominent question for fire ecology. Among the few attempts, Pyne (2001) developed the concept of the 'pyric transition' to highlight humanity's shift in the type and scale of fire practices accompanying industrialization. The pyric transition concept alludes to the well-known 'demographic transition' that describes changes to human population as a consequence of industrialization (Kirk, 1996). In this case, pyric transition refers to landscape fire activity that irrupts from background levels, and then collapses below that level as humans use fossil fuels and the internal combustion engine to replace or suppress landscape burning. Because fire can be as ecologically powerful when removed as when applied, the pyric transition has had substantial consequences for fire management. Globally, it is very difficult to disaggregate the influence of humans on fire regimes (Krawchuk et al., 2009; Lauk & Erb, 2009), so the pyric transition concept is yet to be subjected to a quantitative analysis.

MODEL OF GLOBAL PYRIC PHASES

Humans are the keystone species for fire on Earth, and there is a continuity between biomass burning by hunter–gatherers and then agriculturalists and later fossil fuel consumption following the Industrial Revolution. We suggest that studying the transition from one style of fire management (pyric phase) to another is a key to understanding the dynamics of human and fire interactions, and the consequences that have cascaded through Earth systems and human societies (Fig. 3). For instance, the Aboriginal tradition of frequent patchy fires in northern Australia savannas, which created a fine-scale mosaic of burnt and unburnt areas (Bowman et al., 2004), has been replaced with frequent, very large fires in many areas under European management (Russell-Smith et al., 2007), with an increase in the abundance of flammable grass fuels (Bowman et al., 2007). In some pine-dominant, semi-arid forests of western USA, fire regimes in the prehistoric period were characterized by frequent (< 20-year interval) and extensive surface fires ignited by spatially and temporally varying combinations of lightning and people. European colonization led to a switch from surface fire regimes to infrequent and severe crown fires (Veblen et al., 2000), because of changed fuels that resulted from livestock grazing and fire suppression, the latter using a variety of technologies supported by the State. Conversely, in Mediterranean Basin landscapes the migration of rural populations to metropolitan centres over the last half-century has led to land abandonment and subsequent reduction in livestock grazing. Pastures and grazing areas reverted to shrubland, and this has led to coalescence of fuel continuity, contributing to an increase in large fires (Moreira et al., 2001).

Because all pyric phases in our model (Fig. 3) are still apparent on Earth they remain visible across current land-scapes as chronosequences and are evident in historical time series such as documentary records and palaeoreconstructions. For example, Korontzi et al. (2006) used Moderate Resolution Imaging Spectroradiometer (MODIS) satellite detections of active fires to describe global patterns of agricultural fire use between AD 2001 and 2003, demonstrating that about one-third of all agricultural fires occurred within the Russian federation. Le Page et al. (2010) have highlighted the global imprint of humans on fire activity by analysing the discrepancies between historical and current fire activity and that expected from lightning ignitions, fuel production and fire weather.

Disentangling the influence of human land uses on background fire regimes is a major research challenge, requiring detailed comparative palaeoecological analyses of the effects of past fire activity by contrasting human land use regimes within similar biomes (Whitlock et al., 2010). Likewise, there are sharp contrasts in fire activity within the same biome owing to different styles of land management between adjacent regions. Such geographic patterns provide opportunities to examine 'natural experiments' to discern social and political drivers and ecological and economic consequences (Fig. 4). Such comparative studies require the development of a lexicon and methodology to describe fire regimes, their biophysical consequences, their political and cultural contexts, and economic costs and benefits (Chuvieco et al., 2008).

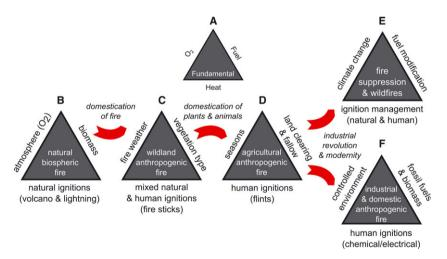


Figure 3 Schematic representation of the model of global pyric phases. The model is based on the classical fire triangle concept, which represents fire as a physiochemical process made up of three vital ingredients: oxygen, heat and fuel (A). With the evolution of terrestrial vegetation, fire was able to become a biospheric phenomenon, given lightning and volcanic ignitions and sufficient oxygen in the atmosphere. Fire activity varied in response to oxygen levels and vegetation types (B). Prehistoric humans domesticated fire, leading to modification of vegetation, by setting fires under suitable weather conditions. The motive for burning varied and included game and habitat management. These prehistoric traditions remain important in many contemporary wildlands, albeit in modified forms (C). Fire is an important tool for clearing land to establish fields and is incorporated into many agricultural systems to burn dead biomass in specific seasons to prepare fields for cultivation, remove post-harvest residues and stimulate pasture growth (D). Industrialization has influenced landscape fire activity by changing ignition patterns, enabling the development of suppression technologies and causing climate change via greenhouse gas pollution (E). Fossil fuels increasingly replaced biomass as an energy source following industrialization (F). All phases remain on Earth, although comparative studies remain rudimentary.

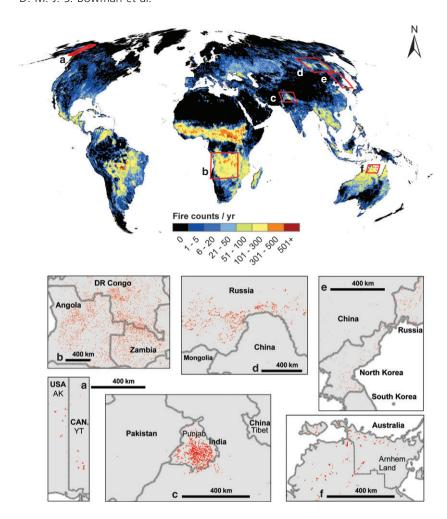


Figure 4 Global distribution of fires generated by human and natural causes, represented as active fire counts per year recorded with the MODIS sensor (Terra) between 2001 and 2007 (Giglio *et al.*, 2006). Panels illustrate fire activity on selected cloud-free days at various locations spanning political boundaries where differences in fire management policy and cultural practices may (c, d, e) or may not (a, b, f) affect fire activity. Images were provided by the MODIS Rapid Response Team at NASA GSFC. http://lancedev.eosdis.nasa.gov/imagery/rapid-response/.

FUTURE GLOBAL FIRE REGIMES

Recent warming trends have been associated with an increase in fire activity in some regions (Hennessy et al., 2005; Westerling et al., 2006; Flannigan et al., 2009; Spracklen et al., 2009), but whether or not this is a manifestation of global climate change remains controversial. Thus, whether extreme fire events, such as Australia's Black Saturday bush fires of February 2009 (Cameron et al., 2009), can be attributed to climate change remains unknown. A positive feedback between climate change and biomass burning is plausible given the direct impact of fire on biogeochemical cycles, particularly carbon fluxes (Bowman et al., 2009). For example, increased atmospheric CO2 may change the mass or combustibility of different fuel types, owing to altered growth rates and competitive abilities, influencing fire regimes and vegetation patterns (Ziska et al., 2005; Wigley et al., 2010). Nonetheless, it is widely assumed that, at the global scale, long-term (i.e. decadal to longer) effects of fire on carbon fluxes are largely cancelled by vegetation regrowth following fire (Solomon, 2007). However, with rapidly changing climates and large social and industrial changes, this assumption may be increasingly (and dangerously) wrong (Bowman et al., 2009). The vast areas of western Russia that were burnt in the summer of AD 2010 provide an example of how anthropogenic global climate change (ACIA, 2004) and socio-political circumstances leading to dysfunctional fire management can alter fire regimes at regional to global scales (Achard *et al.*, 2008).

Fire is a natural disturbance in the boreal biome (Kurz & Apps, 1993) that was apparently controlled by weather and fuel moisture in pre-modern times (Chapin et al., 2006). However, anthropogenic climate change may increase the number of days suitable for burning (Kasischke, 2000), with a corresponding increase in the frequency, intensity and areal extent of fires (Kurz & Apps, 1999; Kasischke & Turetsky, 2006; Flannigan et al., 2009). Increased burning in boreal forests could potentially provide a positive feedback on global warming through the release of greenhouse gases and particulates (Kasischke, 2000; Randerson et al., 2006) and the mobilization of vast quantities of carbon currently stored in frozen soils (Zimov et al., 2006). Alternatively, fire could slow regional warming through the alteration of ecosystem energy balances by changing albedo; for example, reduced tree cover exposes proportionally more snow, thus increasing reflectance (Randerson et al., 2006; Euskirchen et al., 2009). The resolution of this question is of global significance, given that boreal forests sequester 88 Pg C (25% of the global vegetation C pool)

(Dixon *et al.*, 1994) and the soils and sediments of arctic and boreal regions store over 1672 Pg C – a pool more than twice the size of the atmospheric C pool. The extensive fires in western Russia highlight how policy and human land use changes can exacerbate the warming trends observed in boreal regions. These wildfires were clearly associated with extraordinarily warm temperatures that repeatedly exceeded previous daily maximums in thermometer records for 130+ years. Humans are suspected as an ignition source for many of the fire complexes, for reasons ranging from carelessness to economic advantage (Mollicone *et al.*, 2006; Sofronova *et al.*, 2010). For example, logging of burnt forests is permitted by local and regional authorities, thus proving an incentive to set fires in protected forests.

Managing climate, fire, carbon and economic feedbacks in a period of rapid global environmental change necessarily demands consideration of a human dimension to fire regimes across different biomes. At a global scale, uncontrolled fire activity could potentially compound climate change through fire-related greenhouse gas emissions and associated feedbacks. At a local to regional scale, humans must learn to use fire while neither degrading biodiversity and ecosystem services nor threatening human health and wellbeing, and approaches will necessarily vary amongst biomes. In tropical rain forests, nearly all fires are of anthropogenic origin, so eliminating wildfire from this system would have substantial greenhouse gas emission benefits: tropical rain forest wildfires release between 7.5 and 70 Mg ha⁻¹, depending on previous fires, land use history and forest region (Cochrane et al., 1999; Balch et al., 2008), and tropical peat fire events are more severe, possibly exceeding 300 Mg C ha⁻¹ (Page et al., 2002). In flammable biomes, such as tropical savannas and seasonally dry forests, there is often a conflict between fire regimes that support biodiversity and those regimes designed to reduce fire risk to humans and their infrastructure or that support livelihoods such as pastoralism and forestry (Laris, 2002). Global climate change, with associated historically anomalous fire weather, will exacerbate these tensions, as will proposals to change fire regimes in order to reduce greenhouse gas emissions from fires and increase terrestrial carbon stocks (Williams et al., 2004; Laris & Wardell, 2006). Clearly, the management of flammable environments must change with increasing extreme fire weather, yet there remains uncertainty as to the most appropriate and sustainable strategies. Improved knowledge of the following aspects of fire is needed: (1) a better understanding of past fire regimes, (2) how humans currently influence the regional variation in contemporary burning practices, (3) the underlying planning regulations and economic costs and benefits of different types of fire use, (4) social and political responses to risk of fire, and (5) the economic and ecological costs and benefits of fire.

Global modelling, for a range of plausible scenarios, is a critical step in exploring the interactions of greenhouse gas emissions, climate change and human fire usage. The human dimension of fire management has been poorly characterized in global models of fire activity (Lavorel *et al.*, 2007),

although more effort is being directed in this area. Several modelling studies have shown that increasing global temperatures could lead to increases in fire occurrence in some areas of the globe, but to decreases in others (Scholze et al., 2006; Krawchuk et al., 2009; Pechony & Shindell, 2010). Pechony & Shindell (2010) combined global fire and climate modelling to describe changes in fire activity from the pre-industrial period into plausible future climates by assuming that both human ignitions and suppression increased with human population density. While they noted high levels of uncertainty and a paucity of global data on past fire activity, their modelling revealed a switch from moisture-limited fire activity in the pre-industrial period, when human populations were low, to anthropogenic-driven ignition regimes as the Industrial Revolution proceeded in step with human population growth. They predict that, in the 21st century, fire activity may become controlled by increased temperature, overwhelming both human ignitions and suppression efforts. More refined modelling could identify regions where fire and ecosystem management strategies are most likely to have the greatest benefit in reducing greenhouse gas pollution. For example, intentional modification of fire regimes to reduce fire intensities, thereby decreasing greenhouse gas emissions and increasing carbon storage in some landscapes, has been proposed as a strategy to mitigate climate change (Williams et al., 2004; Hurteau et al., 2008), although the global benefit of these interventions remains unknown. Global modelling could also aid in predicting where regional transitions from fire-sensitive to fire-promoting vegetation, such as the grassfire cycle (D'Antonio & Vitousek, 1992), are most likely to occur.

CONCLUSIONS

The ancient human-fire relationship blurs the distinction between natural and anthropogenic fire regimes. Many human cultures appear to have achieved an enduring coexistence with fire, often by domesticating it, as has been done with many plants and animals. In some situations, the development of this coexistence is known to have had substantial ecological effects on the environment. However, the transition from local-scale fire use to the global industrialization that has triggered climate change requires that we turn our attention to the effects of altered fire regimes on the Earth system. This requires better understanding of the diversity of human fire use, especially possible positive and negative feedbacks across a range of scales. This project demands integrative, multidisciplinary perspectives on landscape fire, its ecological effects and relationships with human societies, spanning geographic scales from the local to the global, whilst retaining an ecological and evolutionary frame of reference. Comparative studies of past and current human influences on fire regimes amongst biomes are required to identify excursions from the historical range of variability, a key step in identifying locally sustainable and unsustainable human-fire relationships. An understanding of different cultural traditions and political (local to geopolitical)

influences in the management of fire is essential for evaluating the costs and benefits of contrasting fire regimes within individual landscapes and biomes. For example, Indonesia's decision in the 1980s and 1990s to promote the drainage of carbon-rich peatlands has led directly to catastrophic carbon releases, conservatively estimated at 2-3 Gt (Page et al., 2009). Combustion of these peatlands is strongly controlled by drought, which may become more severe with climate change (van der Werf et al., 2008). Brazil's recent policy changes have contributed to reducing Amazonian deforestation rates dramatically by over 70% (Artaxo, 2010), but climate models predict a high vulnerability of eastern Amazonia to climate change. Collectively, these insights will enable better representation of the diversity of anthropogenic fire regimes in dynamic global vegetation models, which are crucial to understanding the carbon cycle and identifying strategies to manage fire so as to reduce emissions and increase carbon storage. Such an integrated research programme is essential to enable humanity to coexist sustainably with our inherently flammable planet.

ACKNOWLEDGEMENTS

We thank G. Sanders for assistance with preparing the figures, and Sam Wood and William D. Gosling for commenting on an earlier draft. This work was conducted as part of the remit of the Pyrogeography Working Group at the National Center for Ecological Analysis and Synthesis (NCEAS), funded by National Science Foundation (NSF) grant DEB-0553768, at the University of California, Santa Barbara and the State of California, with additional support for J. Balch, a postdoctoral associate at NCEAS.

We record with great sadness the passing of Navjot Sodhi, a member of our NCEAS Working Group. We dedicate this paper to him. Professor Navjot Sodhi made an enormous contribution to conservation biology and was one of the first scientists to highlight the destructive power of fire on tropical rain forest biodiversity.

REFERENCES

- Achard, F., Eva, H.D., Mollicone, D. & Beuchle, R. (2008) The effect of climate anomalies and human ignition factor on wildfires in Russian boreal forests. *Philosophical Transactions of the Royal Society B: Biological Sciences*, **363**, 2329–2337.
- ACIA (2004) Impacts of a warming climate: Arctic climate impact assessment. Cambridge University Press, Cambridge.
- Archibald, S., Roy, D.P., van Wilgen, B.W. & Scholes, R.J. (2009) What limits fire? An examination of drivers of burnt area in Southern Africa. *Global Change Biology*, **15**, 613–630.
- Artaxo, P. (2010) Reductions in deforestation rates in Amazonia. *Global Atmospheric Pollution Forum Newsletter*, **8**, 2–3.

- Balch, J.K., Nepstad, D.C., Brando, P.M., Curran, L.M., Portela, O., de Carvalho, O., Jr & Lefebvre, P. (2008) Negative fire feedback in a transitional forest of southeastern Amazonia. *Global Change Biology*, 14, 2276–2287.
- Bevan, S.L., North, P.R.J., Grey, W.M.F., Los, S.O. & Plummer, S.E. (2009) Impact of atmospheric aerosol from biomass burning on Amazon dry-season drought. *Journal of Geophysical Research*, 114, 1–11.
- Bond, W.J. & Scott, A.C. (2010) Fire and the spread of flowering plants in the Cretaceous. *New Phytologist*, **188**, 1137–1150.
- Bond, W.J., Dickinson, K.J.M. & Mark, A.F. (2004) What limits the spread of fire dependent vegetation? Evidence from geographic variation of serotiny in a New Zealand shrub. *Global Ecology and Biogeography*, **13**, 115–127.
- Bowman, D.M.J.S. & Johnston, F.H. (2005) Wildfire smoke, fire management, and human health. *EcoHealth*, **2**, 76–80.
- Bowman, D.M.J.S., Walsh, A. & Prior, L.D. (2004) Landscape analysis of Aboriginal fire management in Central Arnhem Land, north Australia. *Journal of Biogeography*, **31**, 207–223.
- Bowman, D.M.J.S., Franklin, D.C., Price, O.F. & Brook, B.W. (2007) Land management affects grass biomass in the *Eucalyptus tetrodonta* savannas of monsoonal Australia. *Austral Ecology*, **32**, 446–452.
- Bowman, D.M.J.S., Balch, J.K., Artaxo, P. et al. (2009) Fire in the Earth system. *Science*, **324**, 481–484.
- Bradshaw, W.G. (1988) Fire protection in the urban/wildland interface: who plays what role? *Fire Technology*, **24**, 195–203.
- Bradstock, R.A. (2010) A biogeographic model of fire regimes in Australia: current and future implications. *Global Ecology and Biogeography*, **19**, 145–158.
- Brook, B.W. & Bowman, D.M.J.S. (2002) Explaining the Pleistocene megafaunal extinctions: models, chronologies, and assumptions. *Proceedings of the National Academy of Sciences USA*, 99, 14624–14627.
- Brooks, M.L. & Matchett, J.R. (2006) Spatial and temporal patterns of wildfires in the Mojave Desert, 1980–2004. *Journal of Arid Environments*, **67**, 148–164.
- Buxton, M., Haynes, R., Mercer, D. & Butt, A. (2011) Vulnerability to bushfire risk at Melbourne's urban fringe: the failure of regulatory land use planning. *Geographical Research*, **49**, 1–12.
- Cameron, P.A., Mitra, B., Fitzgerald, M., Scheinkestel, C.D.,
 Stripp, A., Batey, C., Niggemeyer, L., Truesdale, M., Holman,
 P. & Mehra, R. (2009) Black Saturday: the immediate impact of the February 2009 bushfires in Victoria, Australia.
 Medical Journal of Australia, 191, 11–16.
- Chapin, F.S., III, Viereck, L.A., Adams, P., Van Cleve, K., Fastie, C.L., Ott, R.A., Mann, D. & Johnstone, J.F. (2006) Successional processes in the Alaskan boreal forest. Oxford University Press, New York.
- Chuvieco, E., Giglio, L. & Justice, C. (2008) Global characterization of fire activity: toward defining fire regimes from Earth observation data. *Global Change Biology*, **14**, 1488–1502.

- Cochrane, M.A. (2003) Fire science for rainforests. *Nature*, 421, 913–919.
- Cochrane, M.A., Alencar, A., Schulze, M.D., Souza, C.M., Jr, Nepstad, D.C., Lefebvre, P. & Davidson, E.A. (1999) Positive feedbacks in the fire dynamic of closed canopy tropical forests. *Science*, **284**, 1832–1835.
- Crisp, M.D., Isagi, Y., Kato, Y., Cook, L.G. & Bowman, D.M.J.S. (2010) *Livistona* palms in Australia: ancient relics or opportunistic immigrants? *Molecular Phylogenetics and Evolution*, 54, 512–523.
- Crisp, M.D., Burrows, G.E., Cook, L.G., Thornhill, A.H. & Bowman, D.M.J.S. (2011) Flammable biomes dominated by eucalypts originated at the Cretaceous–Palaeogene boundary. *Nature Communications*, **2**, 1–8.
- Crutzen, P.J. (2002) Geology of mankind. Nature, 415, 23.
- Crutzen, P.J. & Steffen, W. (2003) How long have we been in the Anthropocene era? *Climatic Change*, **61**, 251–257.
- D'Antonio, C.M. & Vitousek, P.M. (1992) Biological invasions by exotic grasses, the grass/fire cycle, and global change. *Annual Review of Ecology and Systematics*, **23**, 63–87.
- Dixon, R.K., Brown, S., Houghton, R.A., Solomon, A.M., Trexler, M.C. & Wisniewski, J. (1994) Carbon pools and flux of global forest ecosystems. *Science*, **263**, 185–190.
- Ellis, E.C., Klein Goldewijk, K., Siebert, S., Lightman, D. & Ramankutty, N. (2010) Anthropogenic transformation of the biomes, 1700 to 2000. *Global Ecology and Biogeography*, **19**, 589–606.
- Euskirchen, E.S., McGuire, A.D., Chapin, F.S., Yi, S. & Thompson, C.C. (2009) Changes in vegetation in northern Alaska under scenarios of climate change, 2003–2100: implications for climate feedbacks. *Ecological Applications*, 19, 1022–1043.
- Finney, M.A., McHugh, C.W. & Grenfell, I.C. (2005) Standard landscape-level effects of prescribed burning on two Arizona wildfires. *Canadian Journal of Forest Research*, **35**, 1714–1722.
- Flannery, T. (1994) *The future eaters*. Reed Books, Chatswood, Australia.
- Flannigan, M., Stocks, B., Turetsky, M. & Wotton, M. (2009) Impacts of climate change on fire activity and fire management in the circumboreal forest. *Global Change Biology*, **15**, 549–560.
- Giglio, L., Csiszar, I. & Justice, C.O. (2006) Global distribution and seasonality of active fires as observed with the Terra and Aqua Moderate Resolution Imaging Spectroradiometer (MODIS) sensors. *Journal of Geophysical Research*, 111, 1–12.
- Gill, A.M. (1975) Fire and the Australian flora: a review. *Australian Forestry*, **38**, 4–25.
- Gill, J.L., Williams, J.W., Jackson, S.T., Lininger, K.B. & Robinson, G.S. (2009) Pleistocene megafaunal collapse, novel plant communities, and enhanced fire regimes in North America. *Science*, **326**, 1100–1103.
- González-Cabán, A. (ed.) (2008) Proceedings of the Second International Symposium on Fire Economics, Planning, and Policy: A Global View. General Technical Report PSW-GTR-

- 208 Department of Agriculture, Forest Service, Pacific Southwest Research Station, Albany, CA.
- Goren-Inbar, N., Alperson, N., Kislev, M.E., Simchoni, O., Melamed, Y., Ben-Nun, A. & Werker, E. (2004) Evidence of hominin control of fire at Gesher Benot Ya'aqov, Israel. *Science*, **304**, 725–727.
- Goudsblom, J. (1992) Fire and civilization. Penguin Press, London.
- Hammer, R.B., Radeloff, V.C., Fried, J.S. & Stewart, S.I. (2007) Wildland–urban interface housing growth during the 1990s in California, Oregon, and Washington. *International Jour*nal of Wildland Fire, 16, 255–265.
- Hammer, R.B., Stewart, S.I. & Radeloff, V.C. (2009) Demographic trends, the wildland–urban interface, and wildfire management. *Society and Natural Resources*, **22**, 777–782.
- He, T., Lamont, B.B. & Downes, K.S. (2011) Banksia born to burn. *New Phytologist*, **191**, 184–196.
- Hennessy, K., Lucas, C., Nicholls, N., Bathols, J., Suppiah, R. & Ricketts, J. (2005) *Climate change impacts on fire-weather in south-east Australia*. CSIRO Marine and Atmospheric Research, Aspendale, VIC.
- Hurteau, M.D., Koch, G.W. & Hungate, B.A. (2008) Carbon protection and fire risk reduction: toward a full accounting of forest carbon offsets. Frontiers in Ecology and the Environment, 6, 493–498.
- Jackson, S.T. & Hobbs, R.J. (2009) Ecological restoration in the light of ecological history. *Science*, 325, 567–569.
- Johnston, F.H. (2009) Bushfires and human health in a changing environment. *Australian Family Physician*, **38**, 720–725.
- Kasischke, E.S. (2000) Effects of climate change and fire on carbon storage in North American boreal forests. *Fire, climate change and carbon cycling in the boreal forest* (ed. by E.S. Kasischke and B.J. Stocks), pp. 440–452. Springer-Verlag, New York.
- Kasischke, E.S. & Turetsky, M.R. (2006) Recent changes in the fire regime across the North American boreal region Spatial and temporal patterns of burning across Canada and Alaska. *Geophysical Research Letters*, **33**, L09703.
- Keane, R.E., Hessburg, P.F., Landres, P.B. & Swanson, F.J. (2009) The use of historical range and variability (HRV) in landscape management. *Forest Ecology and Management*, **258**, 1025–1037.
- Keeley, J.E. (2002) Native American impacts on fire regimes of the California coastal ranges. *Journal of Biogeography*, **29**, 303–320.
- Keeley, J.E. & Rundel, P.W. (2005) Fire and the Miocene expansion of C₄ grasslands. *Ecology Letters*, **8**, 683–690.
- Kirk, D. (1996) Demographic transition theory. *Population Studies*, 50, 361–387.
- Kitzberger, T., Brown, P.M., Heyerdahl, E.K., Swetnam, T.W. & Veblen, T.T. (2007) Contingent Pacific–Atlantic Ocean influence on multicentury wildfire synchrony over western North America. *Proceedings of the National Academy of Sciences USA*, **104**, 543–548.

- Kochi, I., Donovan, G.H., Champ, P.A. & Loomis, J.B. (2010) The economic cost of adverse health effects from wildfiresmoke exposure: a review. *International Journal of Wildland Fire*, **19**, 803–817.
- Korontzi, S., McCarty, J., Loboda, T., Kumar, S. & Justice, C. (2006) Global distribution of agricultural fires in croplands from 3 years of Moderate Resolution Imaging Spectroradiometer (MODIS) data. Global Biogeochemical Cycles, 20, 1–15.
- Krawchuk, M.A., Moritz, M.A., Parisien, M.A., Van Dorn, J. & Hayhoe, K. (2009) Global pyrogeography: the current and future distribution of wildfire. *PLoS ONE*, **4**, 5102.
- Kurz, W.A. & Apps, M.J. (1993) Contribution of northern forests to the global C cycle. *Water, Air, and Soil Pollution*, **70**, 163–176.
- Kurz, W.A. & Apps, M.J. (1999) A 70-year retrospective analysis of carbon fluxes in the Canadian forest sector. *Ecological Applications*, 9, 526–547.
- Langner, A. & Siegert, F. (2009) Spatiotemporal fire occurrence in Borneo over a period of 10 years. *Global Change Biology*, **15**, 48–62.
- Laris, P. (2002) Burning the seasonal mosaic: preventative burning strategies in the wooded savanna of southern Mali. *Human Ecology*, **30**, 155–186.
- Laris, P. & Wardell, D. (2006) Good, bad or 'necessary evil'? Reinterpreting the colonial burning experiments in the savanna landscapes of West Africa. *Geographical Journal*, 172, 271–290.
- Lauk, C. & Erb, K.H. (2009) Biomass consumed in anthropogenic vegetation fires: global patterns and processes. *Ecological Economics*, 69, 301–309.
- Lavorel, S., Flannigan, M.D., Lambin, E.F. & Scholes, M.C. (2007) Vulnerability of land systems to fire: interactions among humans, climate, the atmosphere, and ecosystems. *Mitigation and Adaptation Strategies for Global Change*, **12**, 33–53.
- Le Page, Y., Oom, D., Silva, J.M.N., Josson, P. & Pereira, J.M.C. (2010) Seasonality of vegetation fires as modified by human action: observing the deviation from ecoclimatic fire regimes. Global Ecology and Biogeography, 19, 575–588.
- Li, L., Song, W., Ma, J. & Satoh, K. (2009) Artificial neural network approach for modeling the impact of population density and weather parameters on forest fire risk. *International Journal of Wildland Fire*, **18**, 640–647.
- Lohman, D.J., Bickford, D. & Sodhi, N.S. (2007) The burning issue. *Science*, **316**, 376.
- Lyons, W.A., Nelson, T.E., Williams, E.R., Cramer, J.A. & Turner, T.R. (1998) Enhanced positive cloud-to-ground lightning in thunderstorms ingesting smoke from fires. *Science*, **282**, 77–80.
- Marlon, J.R., Bartlein, P.J., Carcaillet, C., Gavin, D.G., Harrison, S.P., Higuera, P.E., Joos, F., Power, M.J. & Prentice, I.C. (2008) Climate and human influences on global biomass burning over the past two millennia. *Nature Geoscience*, **1**, 697–702.

- Marlon, J.R., Bartlein, P.J., Walsh, M.K. et al. (2009) Wildfire responses to abrupt climate change in North America. *Proceedings of the National Academy of Sciences USA*, **106**, 2519–2524.
- McWethy, D.B., Whitlock, C., Wilmshurst, J.M., McGlone, M.S., Fromont, M., Li, X., Dieffenbacher-Krall, A., Hobbs, W.O., Fritz, S.C. & Cook, E.R. (2010) Rapid landscape transformation in South Island, New Zealand following initial Polynesian settlement. *Proceedings of the National Academy of Sciences USA*, 107, 21343–21348.
- Miller, G., Friedel, M., Adam, P. & Chewings, V. (2010) Ecological impacts of buffel grass (*Cenchrus ciliaris* L.) invasion in central Australia does field evidence support a fire-invasion feedback? *The Rangeland Journal*, **32**, 353–365.
- Miller, G.H., Fogel, M.L., Magee, J.W., Gagan, M.K., Clarke, S.J. & Johnson, B.J. (2005) Ecosystem collapse in Pleistocene Australia and a human role in megafaunal extinction. *Science*, **309**, 287.
- Mollicone, D., Eva, H.D. & Achard, F. (2006) Human role in Russian wild fires. *Nature*, **440**, 436–437.
- Moreira, F., Rego, F.C. & Ferreira, P.G. (2001) Temporal (1958–1995) pattern of change in a cultural landscape of northwestern Portugal: implications for fire occurrence. *Landscape Ecology*, **16**, 557–567.
- Moritz, M.A., Keeley, J.E., Johnson, E.A. & Schaffner, A.A. (2004) Testing a basic assumption of shrubland fire management: how important is fuel age? *Frontiers in Ecology and the Environment*, **2**, 67–72.
- Moritz, M.A., Moody, T.J., Krawchuk, M.A., Hughes, M. & Hall, A. (2010) Spatial variation in extreme winds predicts large wildfire locations in chaparral ecosystems. *Geophysical Research Letters*, 37, L04801.
- Murphy, B.P., Williamson, G.J. & Bowman, D.M.J.S. (2011) Did central Australian megafaunal extinction coincide with abrupt ecosystem collapse or gradual climate change? *Global Ecology and Biogeography*, doi: 10.1111/j.1466-8238.2011. 00668.x.
- Olson, S.L. & James, H.F. (1982) Fossil birds from the Hawaiian Islands: evidence for wholesale extinction by man before western contact. *Science*, **217**, 633–635.
- Page, S., Hoscilo, A., Langner, A., Tansey, K., Siegert, F., Limin, S. & Rieley, J. (2009) Tropical peatland fires in Southeast Asia. Tropical fire ecology: climate change, land use and ecosystem dynamics (ed. by M.A. Cochrane), pp. 263–287. Springer-Praxis, Heidelberg.
- Page, S.E., Siegert, F., Rieley, J.O., Boehm, H.V., Jaya, A. & Limin, S. (2002) The amount of carbon released from peat and forest fires in Indonesia during 1997. *Nature*, 420, 61– 65
- Pausas, J.G. & Keeley, J.E. (2009) A burning story: the role of fire in the history of life. *BioScience*, **59**, 593–601.
- Pechony, O. & Shindell, D.T. (2010) Driving forces of global wildfires over the past millennium and the forthcoming century. *Proceedings of the National Academy of Sciences USA*, **107**, 19167–19170.

- Power, M.J., Marlon, J., Ortiz, N. *et al.* (2008) Changes in fire regimes since the Last Glacial Maximum: an assessment based on a global synthesis and analysis of charcoal data. *Climate Dynamics*, **30**, 887–907.
- Pyne, S. (2000) Vestal fire: an environmental history, told through fire, of Europe and Europe's encounter with the world. University of Washington Press, Seattle, WA.
- Pyne, S.J. (2001) *Fire: a brief history*. University of Washington Press, Seattle, WA.
- Radeloff, V.C., Hammer, R.B., Stewart, S.I., Fried, J.S., Holcomb, S.S. & McKeefry, J.F. (2005) The wildland urban interface in the United States. *Ecological Applications*, 15, 799–805.
- Randerson, J.T., Liu, H., Flanner, M.G., Chambers, S.D., Jin, Y., Hess, P.G., Pfister, G., Mack, M.C., Treseder, K.K., Welp, L.R., Chapin, F.S., Harden, J.W., Goulden, M.L., Lyons, E., Neff, J.C., Schuur, E.A.G. & Zender, C.S. (2006) The impact of boreal forest fire on climate warming. *Science*, 314, 1130–1132.
- Roberts, R.G. & Brook, B.W. (2010) Turning back the clock on the extinction of megafauna in Australia. *Quaternary Science Reviews*, **29**, 593–595.
- Roebroeks, W. & Villa, P. (2011) On the earliest evidence for habitual use of fire in Europe. *Proceedings of the National Academy of Sciences USA*, **108**, 5209–5214.
- Russell-Smith, J., Yates, C.P., Whitehead, P.J., Smith, R., Craig, R., Allan, G.E., Thackway, R., Frakes, I., Cridland, S. & Meyer, M.C.P. (2007) Bushfires 'down under': patterns and implications of contemporary Australian landscape burning. *International Journal of Wildland Fire*, 16, 361–377.
- Savage, M. & Swetnam, T.W. (1990) Early 19th-century fire decline following sheep pasturing in a Navajo ponderosa pine forest. *Ecology*, **71**, 2374–2378.
- Schoennagel, T., Nelson, C.R., Theobald, D.M., Carnwath, G.C. & Chapman, T.B. (2009) Implementation of National Fire Plan treatments near the wildland–urban interface in the western United States. *Proceedings of the National Academy of Sciences USA*, **106**, 10706–10711.
- Scholze, M., Knorr, W., Arnell, N.W. & Prentice, I.C. (2006) A climate-change risk analysis for world ecosystems. *Proceedings of the National Academy of Sciences USA*, **103**, 13116–13120.
- Scott, A.C. (2000) The pre-Quaternary history of fire. *Palaeogeography*, *Palaeoclimatology*, *Palaeoecology*, **164**, 281–329.
- Scott, A.C. (2010) Charcoal recognition, taphonomy and uses in palaeoenvironmental analysis. *Palaeogeography, Palaeo-climatology, Palaeoecology*, 291, 11–39.
- Simon, M.F., Grether, R., de Queiroz, L.P., Skema, C., Pennington, R.T. & Hughes, C.E. (2009) Recent assembly of the Cerrado, a neotropical plant diversity hotspot, by in situ evolution of adaptations to fire. *Proceedings of the National Academy of Sciences USA*, **106**, 20359–20364.
- Sofronova, T.M., Volokitina, A.V. & Sofronov, M.A. (2010) Russian disarray. *Wildfire Magazine*, **July/August**, 12–18.

- Solomon, S. (2007) Climate change 2007: the physical science basis. Cambridge University Press, Cambridge.
- Spracklen, D.V., Mickley, L.J., Logan, J.A., Hudman, R.C., Yevich, R., Flannigan, M.D. & Westerling, A.L. (2009) Impacts of climate change from 2000 to 2050 on wildfire activity and carbonaceous aerosol concentrations in the western United States. *Journal Geophysical Research*, 114, D20301.
- Steffen, W., Crutzen, P.J. & McNeill, J.R. (2007) The Anthropocene: are humans now overwhelming the great forces of nature? *Ambio*, **36**, 614–621.
- Steffen, W., Grinevald, J., Crutzen, P. & McNeill, J. (2011) The Anthropocene: conceptual and historical perspectives. *Philosophical Transactions of the Royal Society A: Mathematical, Physical and Engineering Sciences*, **369**, 842–867.
- Syphard, A.D., Radeloff, V.C., Keeley, J.E., Hawbaker, T.J., Clayton, M.K., Stewart, S.I. & Hammer, R.B. (2007) Human influence on California fire regimes. *Ecological Applications*, 17, 1388–1402.
- Teague, B., Mcleod, R. & Pascoe, S. (2010) *The 2009 Victoria bushfires Royal Commission final report*. Government Printer for the State of Victoria, Melbourne.
- Veblen, T.T., Kitzberger, T. & Donnegan, J. (2000) Climatic and human influences on fire regimes in ponderosa pine forests in the Colorado Front Range. *Ecological Applications*, 10, 1178–1195.
- Venevsky, S., Thonicke, K., Sitch, S. & Cramer, W. (2002) Simulating fire regimes in human-dominated ecosystems: Iberian Peninsula case study. Global Change Biology, 8, 984–998.
- Wardle, D.A., Zackrisson, O., Hörnberg, G. & Gallet, C. (1997) The influence of island area on ecosystem properties. *Science*, 277, 1296–1299.
- van der Werf, G.R., Dempewolf, J., Trigg, S., Randerson, J., Kasibhatla, P., Giglio, L., Murdiyarso, D., Peters, W., Morton, D., Collatz, G., Dolman, A. & DeFries, R. (2008) Climate regulation of fire emissions and deforestation in equatorial Asia. *Proceedings of the National Academy of Sciences USA*, **105**, 20350–20355.
- Westerling, A.L., Hidalgo, H.G., Cayan, D.R. & Swetnam, T.W. (2006) Warming and earlier spring increase western US forest wildfire activity. *Science*, **313**, 940–943.
- Whitlock, C., Higuera, P.E., McWethy, D.B. & Briles, C.E. (2010) Paleoecological perspectives on fire ecology: revisiting the fire-regime concept. *Open Ecology Journal*, **3**, 6–23.
- Wigley, B.J., Bond, W.J. & Hoffman, M.T. (2010) Thicket expansion in a South African savanna under divergent land use: local vs. global drivers? *Global Change Biology*, **16**, 964–976
- van Wilgen, B.W., Govender, N., Biggs, H.C., Ntsala, D. & Funda, X.N. (2004) Response of savanna fire regimes to changing fire-management policies in a large African national park. *Conservation Biology*, **18**, 1533–1540.

Williams, R.J., Hutley, L.B., Cook, G.D., Russell-Smith, J., Edwards, A. & Chen, X. (2004) Viewpoint: Assessing the carbon sequestration potential of mesic savannas in the Northern Territory, Australia: approaches, uncertainties and potential impacts of fire. *Functional Plant Biology*, **31**, 415–422.

Wrangham, R.W. (2009) Catching fire: how cooking made us human. Basic Books, New York.

Zalasiewicz, J., Williams, M., Haywood, A. & Ellis, M. (2011) The Anthropocene: a new epoch of geological time? *Philosophical Transactions of the Royal Society A: Mathematical, Physical and Engineering Sciences*, **369**, 835–841.

Zimov, S.A., Schuur, E.A.G. & Chapin, F.S., III (2006) Permafrost and the global carbon budget. *Science*, **312**, 1612–1613.

Ziska, J.B., Reeves, L.H. & Blank, B. (2005) The impact of recent increases in atmospheric CO₂ on biomass production

and vegetative retention of cheatgrass (*Bromus tectorum*): implications for fire disturbance. *Global Change Biology*, **11**, 1325–1332.

BIOSKETCH

The paper is a product of a National Center for Ecological Analysis and Synthesis Pyrogeography working group organized by D.M.J.S.B. and J.K.B.

Author contributions: D.M.J.S.B. led the writing with contributions from all authors. The figures and tables were developed by D.M.J.S.B., J.K.B., W.J.B., C.A.K., M.A.K., S.J.P., A.C.S. and T.S.

Editor: Robert Whittaker